IMAGES OF ARABIA A PRESENTATION FROM AN ARCHITECT'S SKETCH BOOK

Ellahi Ishteeaque

College of Environmental Design, University of Petroleum and Minerals, Dhahran, Saudi Arabia



Figure 1. Fishing Boats off Tarut Island

0377-9211/82/020147-04\$01.00 ©1982 by The University of Petroleum and Minerals




Figure 2. Old Mud Fortification at Darin




Figure 3. A View of the Vanishing Oasis of Darriyah near Riyadh, recorded in 1978




Figure 4. One of the Few Remaining Ramparts of Qallah at Qatif



Figure 5. Ramshackle of Qallah at Qatif




Figure 6. Campus View of UPM

Figure 7. North View of UPM Nestled in the Jebel




Figure 8. A Terraced Valley in Asir




Figure 9. Houses in Abha



Figure 10. The Last Remaining Mud Tower on the Tarut Coast Line



Figure 11. The Historic Castle of 'Qasar Abrahim' in Hofuf